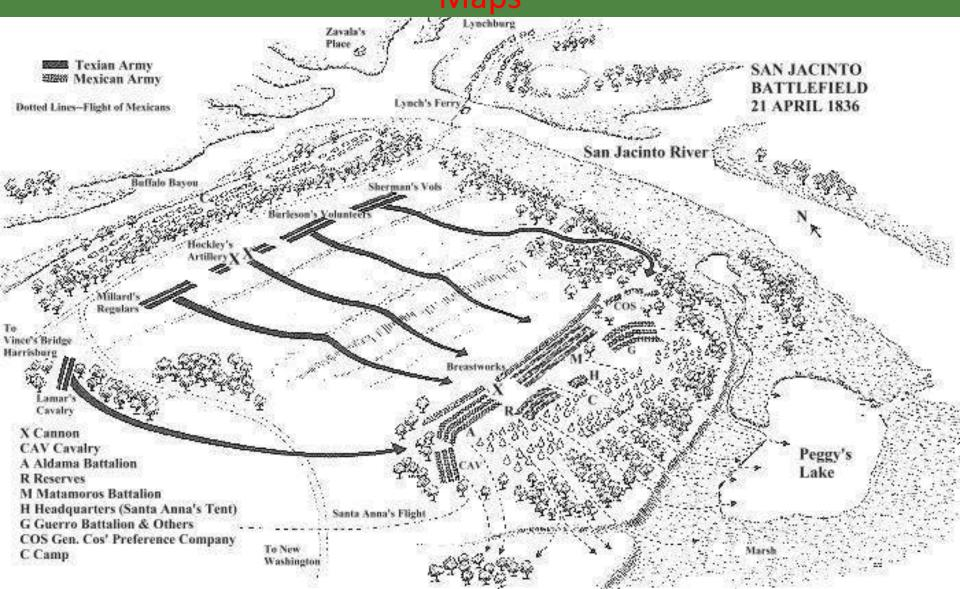
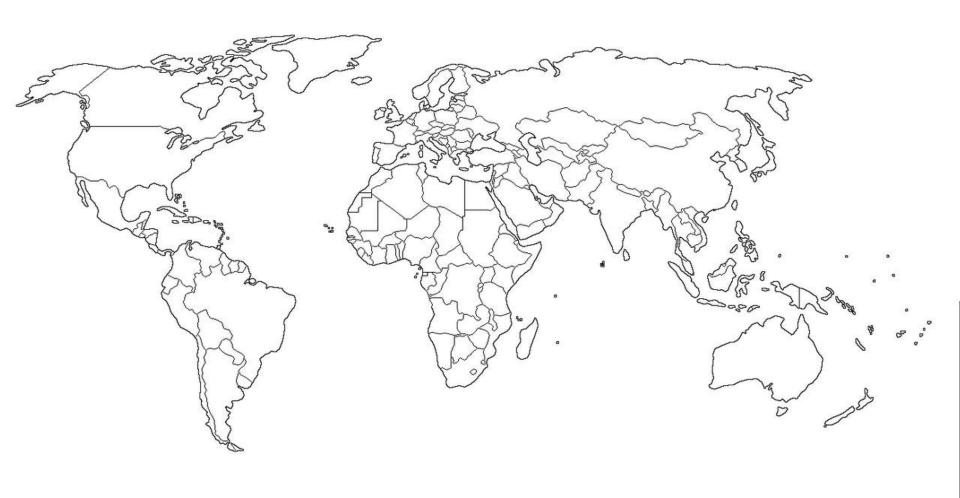
The Texas Revolution Maps



The Battle of San Jacinto was the decisive battle of the Texas Revolution. This image is courtesy of tamu.edu.

MexicoFind Mexico on this map of the world.



This is a political map of the world. This image is courtesy of the blankmap.org.

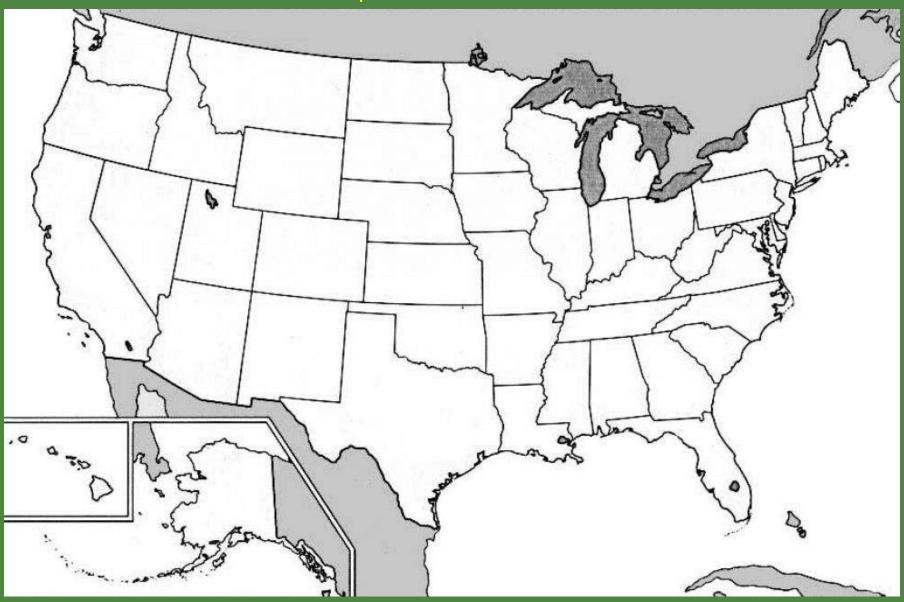
Mexico

Find Mexico on this map of the world.



Mexico is now colored red. This is a political map of the world. This image is courtesy of the blankmap.org.

TexasFind Texas on this map of the 50 States of the United States.



This image shows the 50 States of the United States. This image is courtesy of the University of Texas.

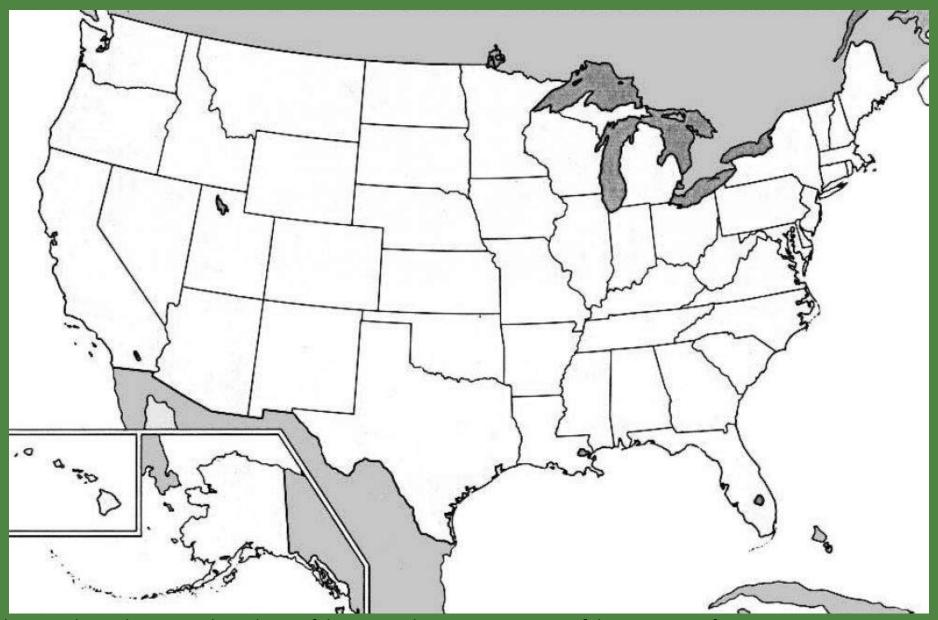
TexasFind Texas on this map of the 50 States of the United States.



Texas is now colored red. Texas was its own separate republic from 1836-1845. On December 29, 1845, Texas became the 28th State. This image shows the 50 States of the United States. This image is courtesy of the University of Texas.

San Antonio, Texas

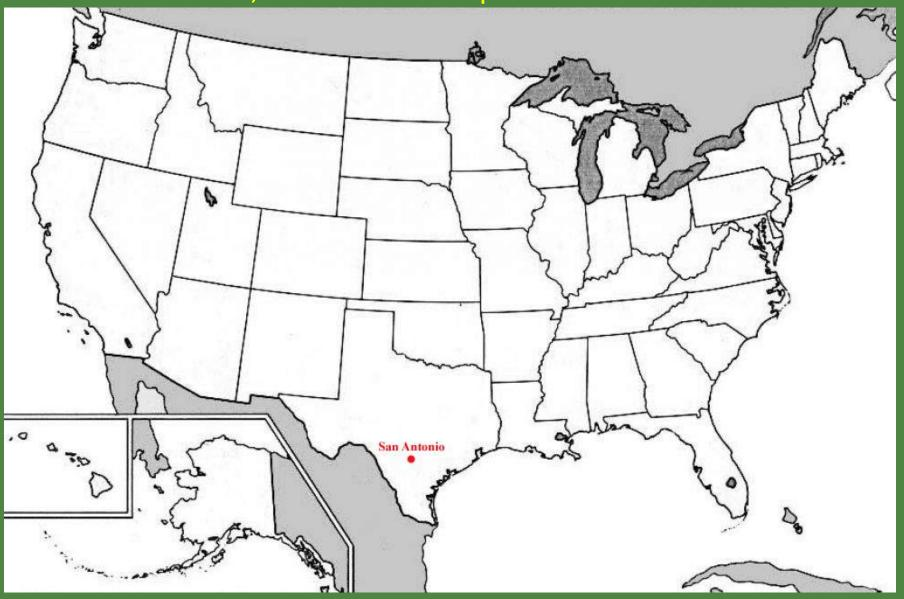
Find San Antonio, Texas on this map of the current United States.



This map shows the present boundaries of the states. The image is courtesy of the University of Texas.

San Antonio, Texas

Find San Antonio, Texas on this map of the current United States.



San Antonio, Texas is now marked by a red dot and the words "San Antonio." This image is courtesy of the University of Texas.