The Oregon Country Maps



The Oregon Country was located in what is now the United States and Canada. This image is courtesy of Wikimedia Commons.

Oregon Country

Find the Oregon Country on this map.



This map shows the present boundaries of the United States and Canada. The image is courtesy of buzzquotes.com.

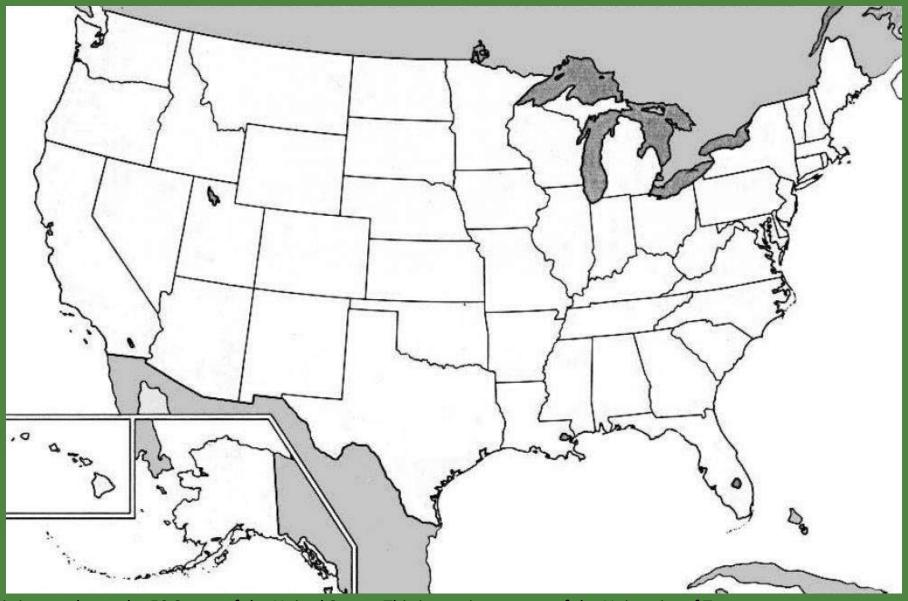
Oregon CountryFind the Oregon Country on this map.



The Oregon Country is now highlighted in red. This image is courtesy of buzzquotes.com.

Missouri

Find Missouri on this map of the 50 States of the United States.



This image shows the 50 States of the United States. This image is courtesy of the University of Texas.

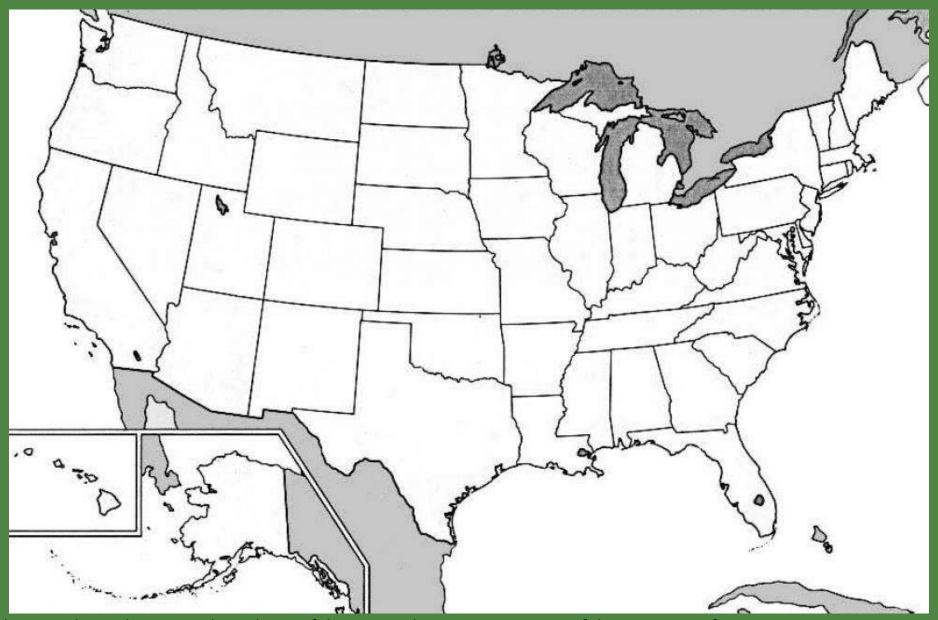
MissouriFind Missouri on this map of the 50 States of the United States.



Missouri is now colored red. As part of the Missouri Compromise, Missouri became the 24th State in 1820. This image shows the 50 States of the United States. This image is courtesy of the University of Texas.

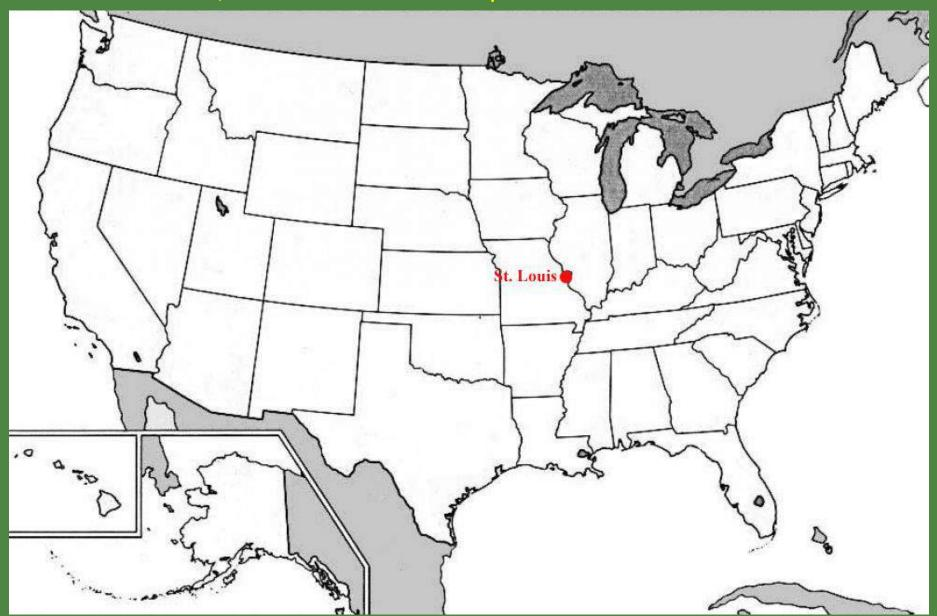
St. Louis, Missouri

Find St. Louis, Missouri on this map of the current United States.



St. Louis, Missouri

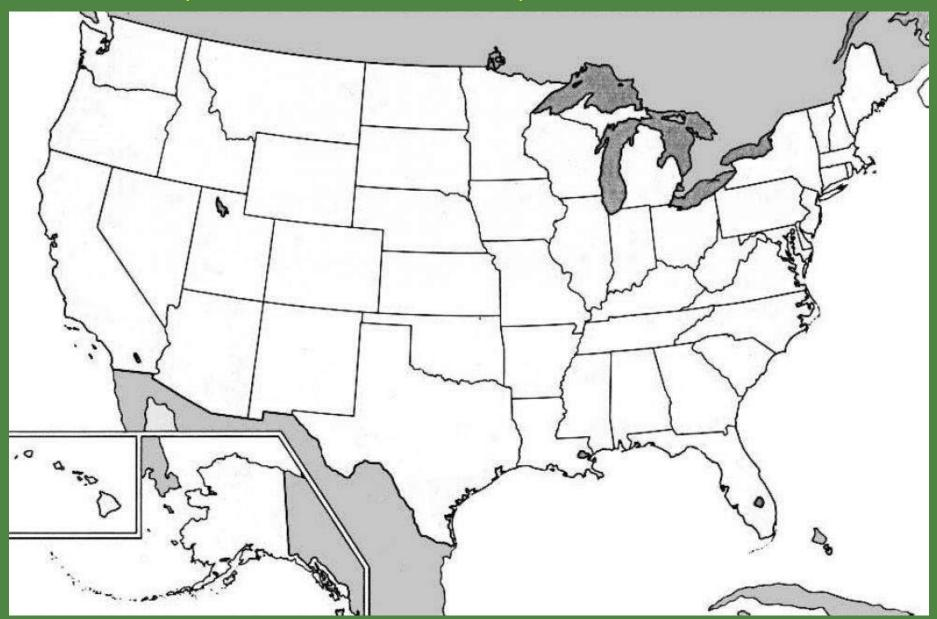
Find St. Louis, Missouri on this map of the current United States.



St. Louis, Missouri is now marked by a red dot and the words "St. Louis." The image is courtesy of the University of Texas.

Independence, Missouri

Find Independence, Missouri on this map of the current United States.



Independence, Missouri

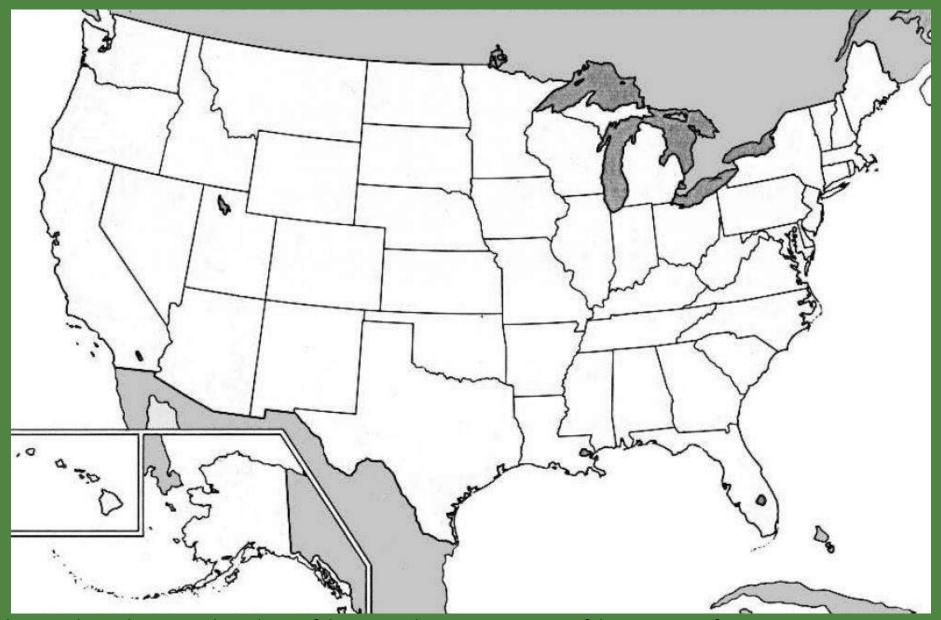
Find Independence, Missouri on this map of the current United States.



Independence, Missouri is now marked by a red dot and the word "Independence." The image is courtesy of the University of Texas.

Missouri River

Find the Missouri River on this map of the United States.



Missouri River

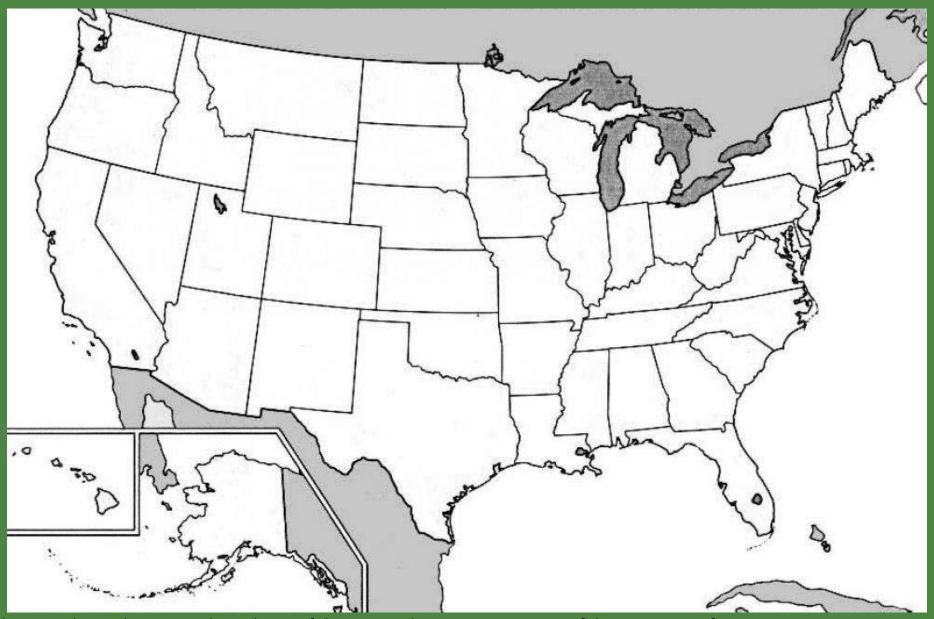
Find the Missouri River on this map of the United States.



The Missouri River is now highlighted in blue. The image is courtesy of the University of Texas.

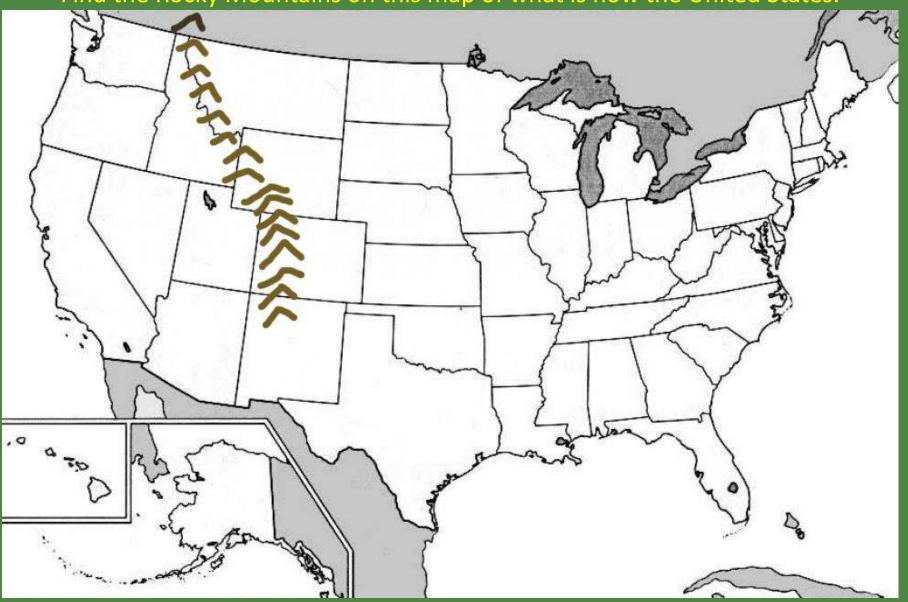
Rocky Mountains

Find the Rocky Mountains on this map of what is now the United States.



Rocky Mountains


Find the Rocky Mountains on this map of what is now the United States.



This map shows the fine artwork of Mr. Househ in placing brown lines in the approximate area where the Rocky Mountains are located. The image is courtesy of the University of Texas.

Columbia River

Find the Columbia River on this map of the United States.



Columbia River

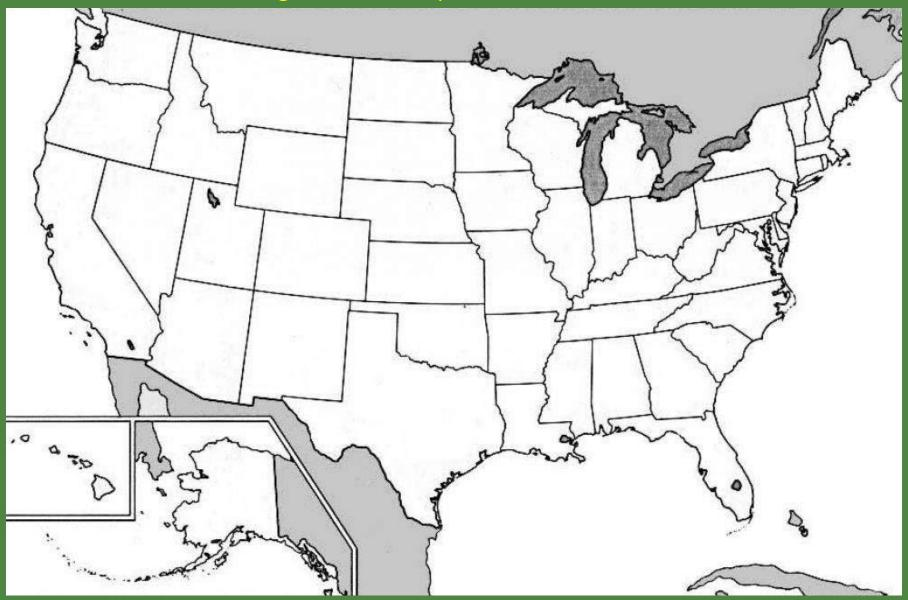
Find the Columbia River on this map of the United States.



The Columbia River is now highlighted in blue. The image is courtesy of the University of Texas.

Oregon

Find the State of Oregon on this map of the 50 States of the United States.



This image shows the 50 States of the United States. This image is courtesy of the University of Texas.

Oregon

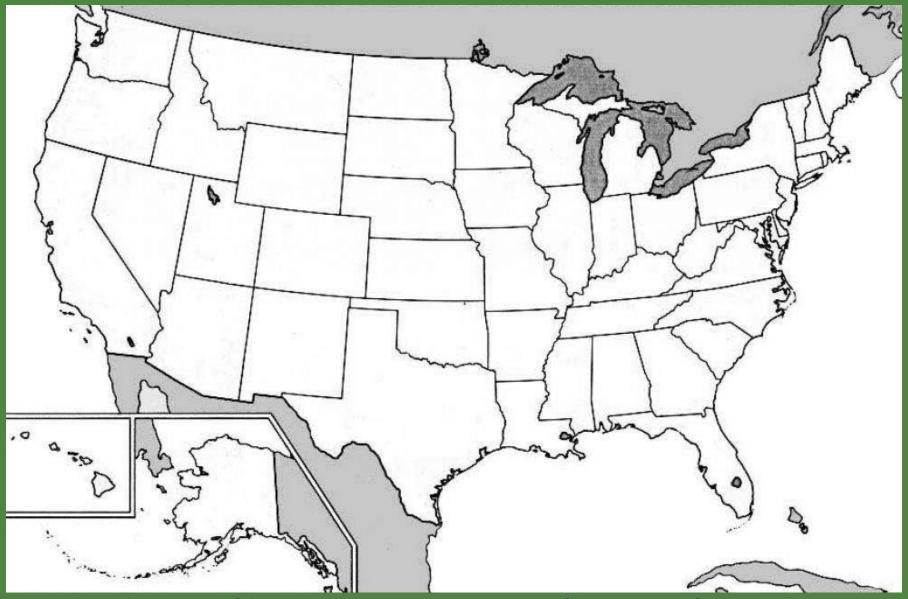
Find the State of Oregon on this map of the 50 States of the United States.



Oregon is now colored red. Oregon became the 33rd State on February 14, 1859. This image shows the 50 States of the United States. This image is courtesy of the University of Texas.

Washington State

Find the State of Washington on this map of the 50 States of the United States.



This image shows the 50 States of the United States. This image is courtesy of the University of Texas.

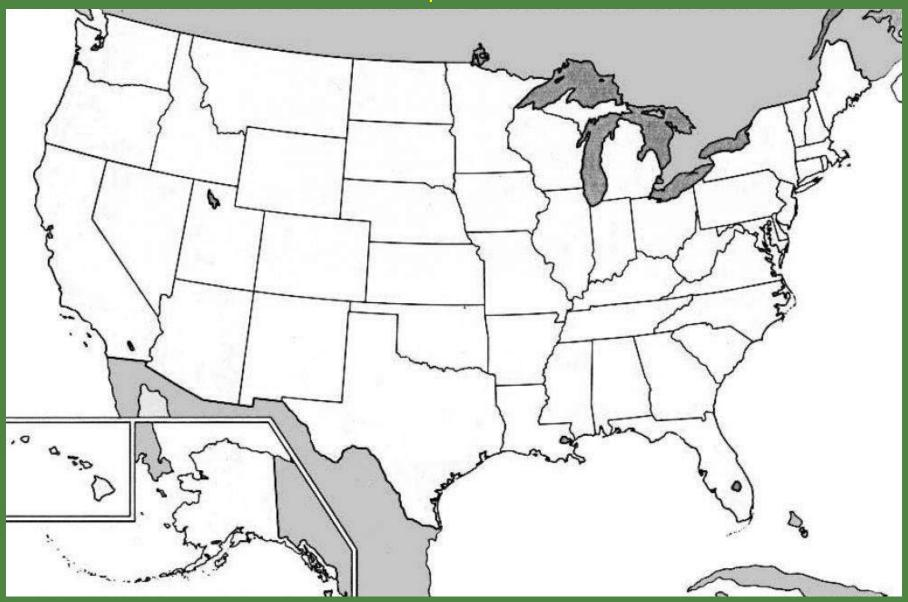
Washington State

Find the State of Washington on this map of the 50 States of the United States.



Washington is now colored red. Washington became the 42nd State on November 11, 1889. This image shows the 50 States of the United States. This image is courtesy of the University of Texas.

IdahoFind the State of Idaho on this map of the 50 States of the United States.



This image shows the 50 States of the United States. This image is courtesy of the University of Texas.

Idaho


Find the State of Idaho on this map of the 50 States of the United States.



Idaho is now colored red. Idaho became the 43rd State on July 3, 1890. This image shows the 50 States of the United States. This image is courtesy of the University of Texas.

Oregon Trail

Find the Oregon Trail on this map of the current United States.



Oregon Trail

Find the Oregon Trail on this map of the current United States.



The Oregon Trail is now marked by a red line beginning at Independence, Missouri, and ending at Oregon City, Oregon. The image is courtesy of the University of Texas.