# **English Colonies**

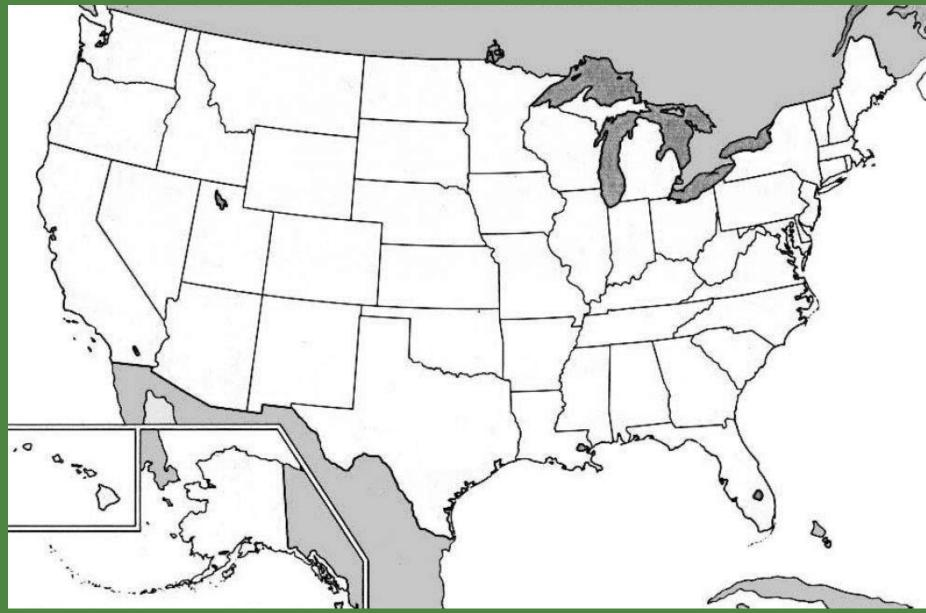
Maps



This image shows original 13 colonies that eventually became the first 13 states of the United States. With the exception of Virginia, this map approximates their present boundaries. The image is courtesy of humanities7.wordpress.com.

## **The 13 British Colonies**

Find The 13 British Colonies on this map of the current United States.



## **The 13 British Colonies**

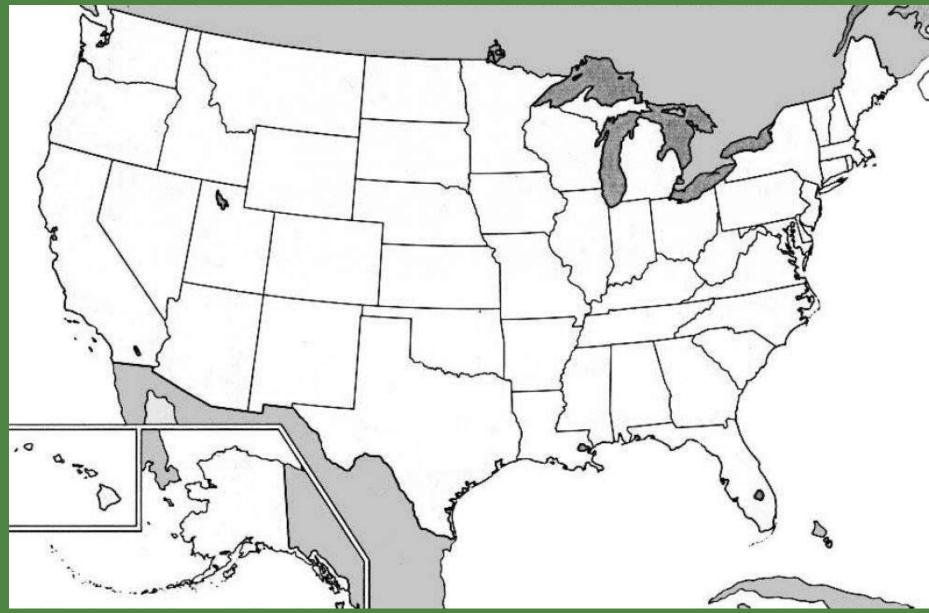
Find The 13 British Colonies on this map of the current United States.



The 13 original states are now highlighted in red. The image is courtesy of imageck.com.

## Philadelphia

#### Find Philadelphia on this map of the current United States.



## Philadelphia

Find Philadelphia on this map of the current United States.



Philadelphia is now marked by a red dot and the word "Philadelphia." The image is courtesy of the University of Texas.

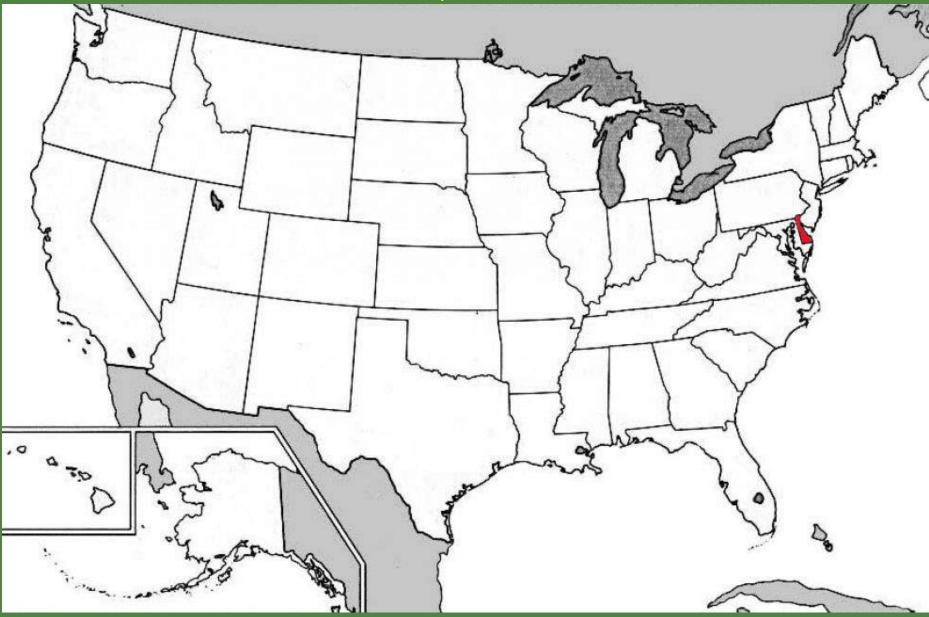
## Delaware

#### Find Delaware on this map of the current United States.



#### Delaware

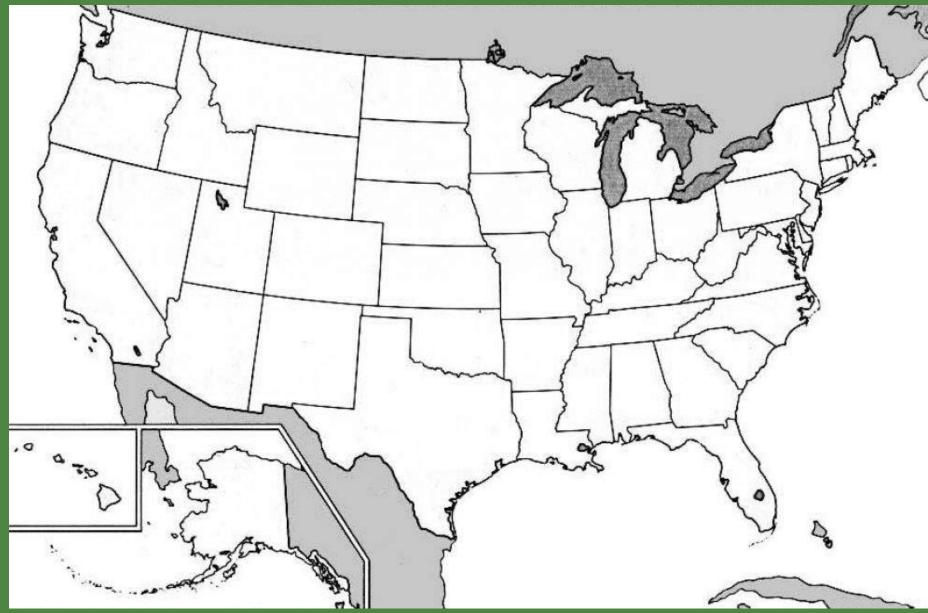
#### Find Delaware on this map of the current United States.



Delaware is now colored red. This image is courtesy of the University of Texas.

## Pennsylvania

#### Find Pennsylvania on this map of the current United States.



## Pennsylvania

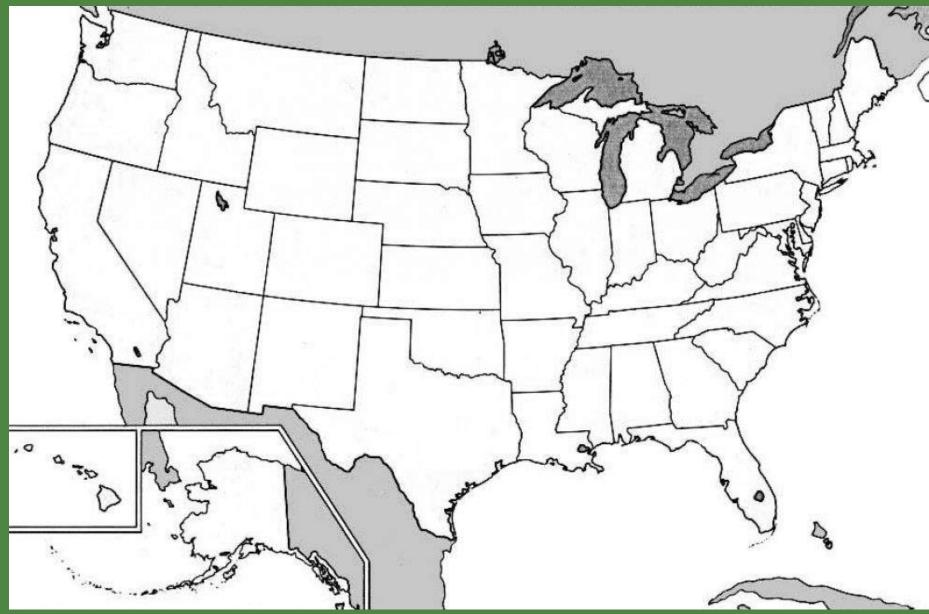
Find Pennsylvania on this map of the current United States.



Pennsylvania is now colored red. This image is courtesy of the University of Texas.

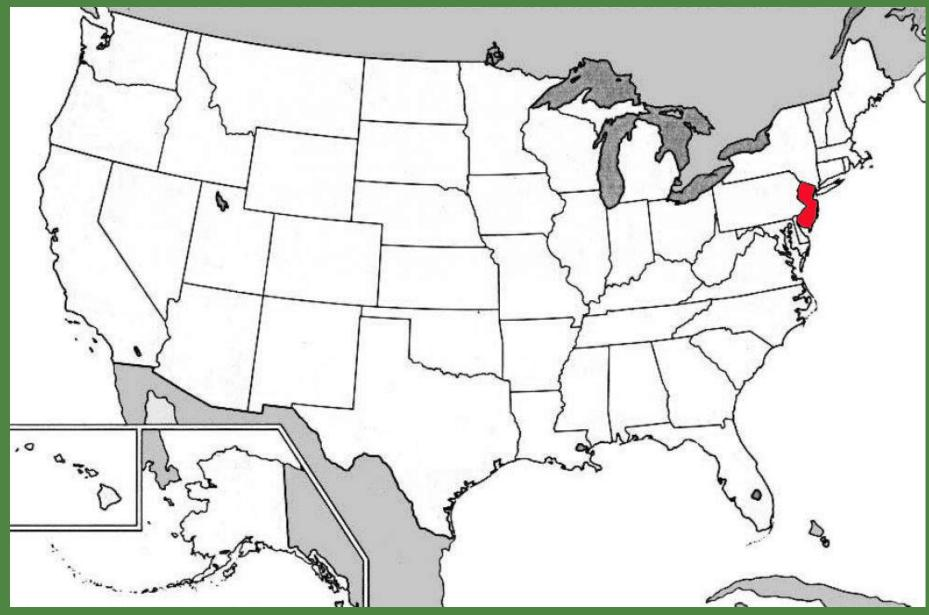
## **New Jersey**

#### Find New Jersey on this map of the current United States.



## **New Jersey**

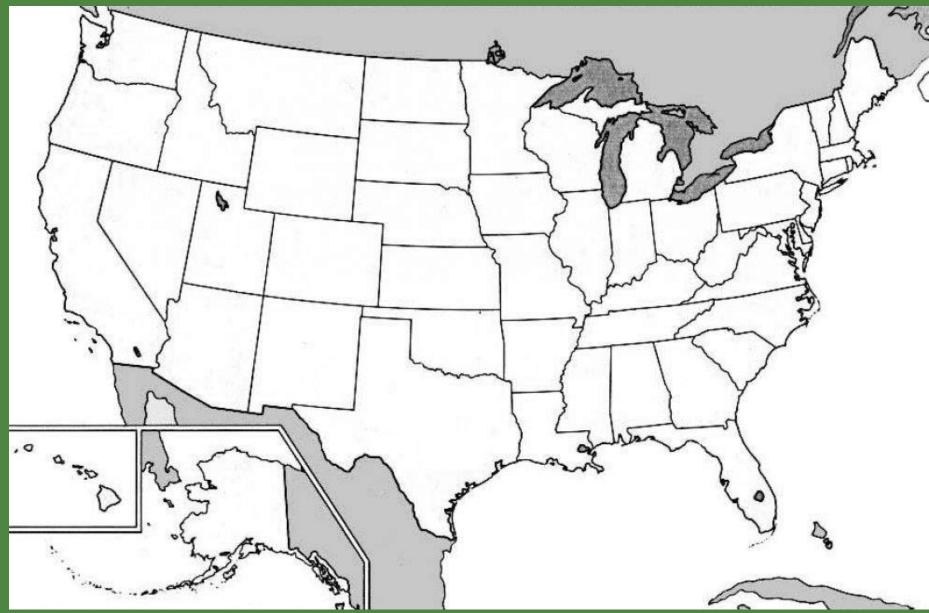
#### Find New Jersey on this map of the current United States.



New Jersey is now colored red. This image is courtesy of the University of Texas.

#### **New York**

## Find New York on this map of the current United States.



#### **New York**


Find New York on this map of the current United States.



New York is now colored red. The image is courtesy of the University of Texas.

## Virginia Before 1863

Find Virginia on this map of the current United States.



#### Virginia Before 1863


Find Virginia on this map of the current United States.



Virginia before 1863 is now colored red. During that time it included what is now the State of West Virginia. The image is courtesy of the University of Texas.

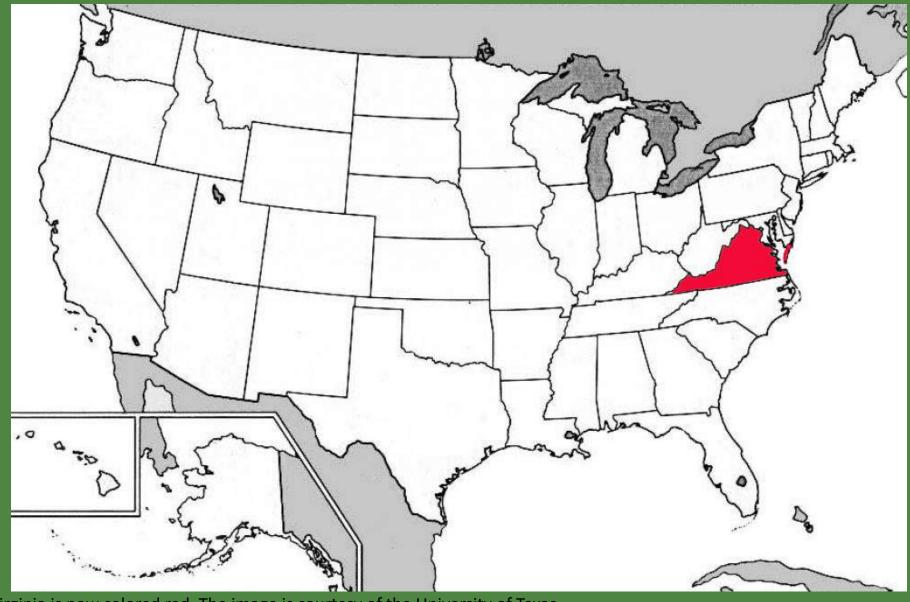
## Virginia

#### Find Virginia on this map of the current United States.



#### Virginia


## Find Virginia on this map of the current United States.



Virginia is now colored red. The image is courtesy of the University of Texas.

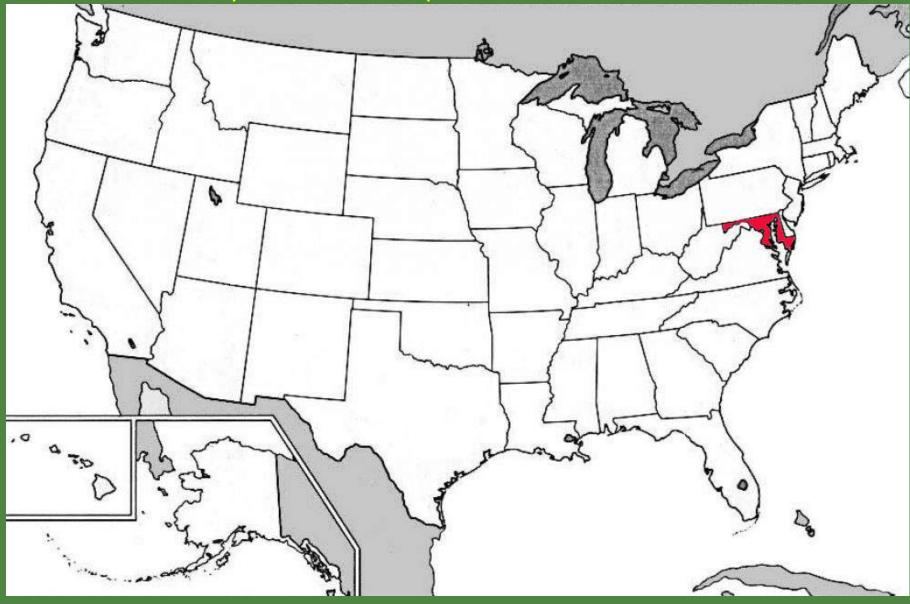
## Maryland

#### Find Maryland on this map of the current United States.



#### Maryland

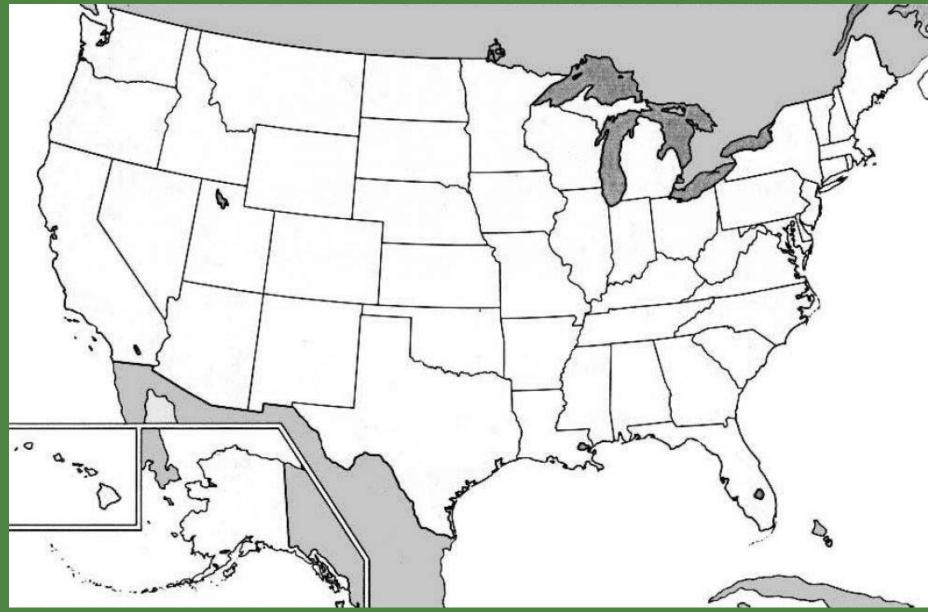
## Find Maryland on this map of the current United States.



Maryland is now colored red. The image is courtesy of the University of Texas.

## **North Carolina**

#### Find North Carolina on this map of the current United States.



#### **North Carolina**


Find North Carolina on this map of the current United States.



North Carolina is now colored red. The image is courtesy of the University of Texas.

## **South Carolina**

#### Find South Carolina on this map of the current United States.



#### **South Carolina**


Find South Carolina on this map of the current United States.



South Carolina is now colored red. The image is courtesy of the University of Texas.

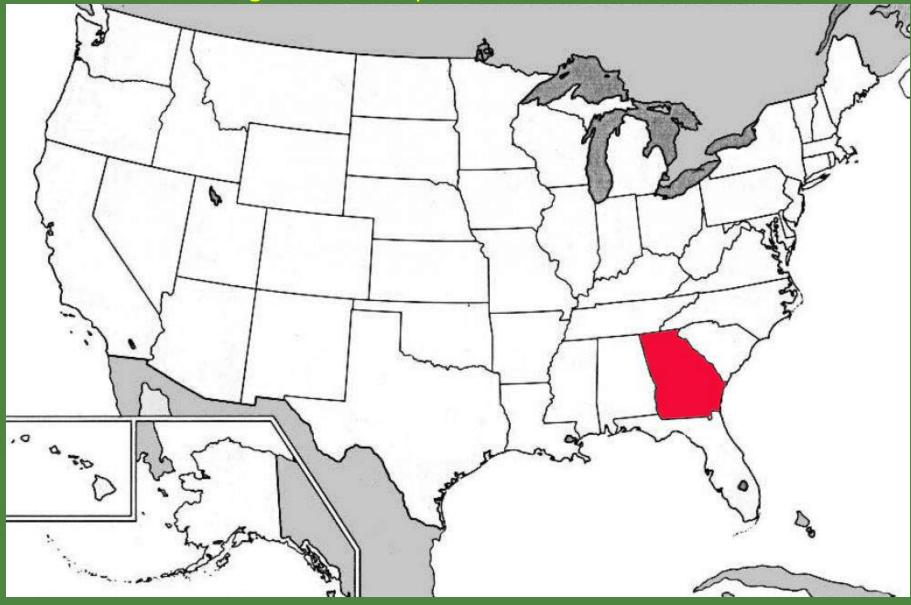
## Georgia

#### Find Georgia on this map of the current United States.



## Georgia

## Find Georgia on this map of the current United States.



Georgia is now colored red. The image is courtesy of the University of Texas.

## Massachusetts

Find Massachusetts on this map of the 50 States of the United States.



This image shows the 50 States of the United States. This image is courtesy of the University of Texas.

## Massachusetts

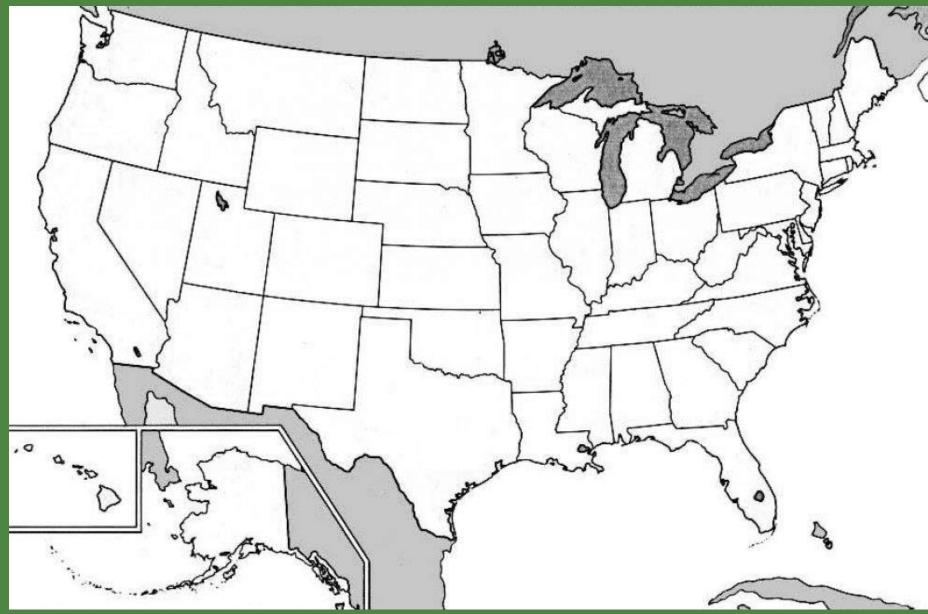
Find Massachusetts on this map of the 50 States of the United States.



Massachusetts is now colored red. On February 6, 1788, Massachusetts became the 6<sup>th</sup> State. This image shows the 50 States of the United States. This image is courtesy of the University of Texas.

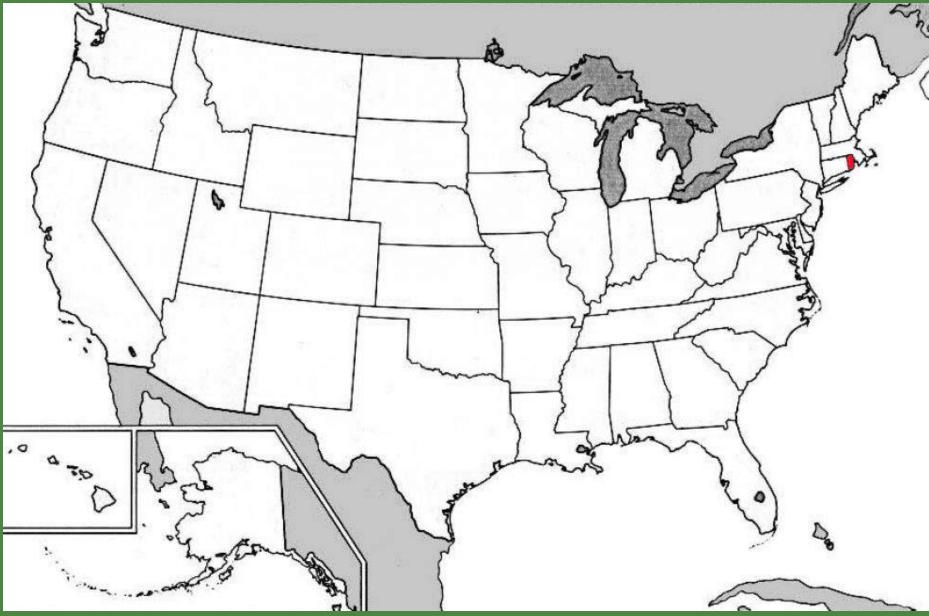
## **Rhode Island**

Find Rhode Island on this map of the current United States.



## **Rhode Island**

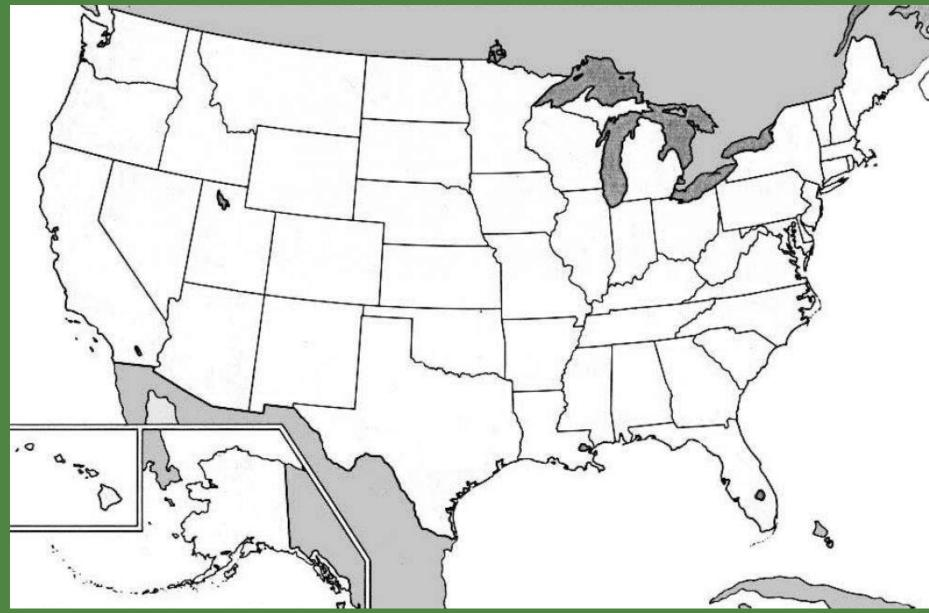
Find Rhode Island on this map of the current United States.



Rhode Island is now colored red. The image is courtesy of the University of Texas.

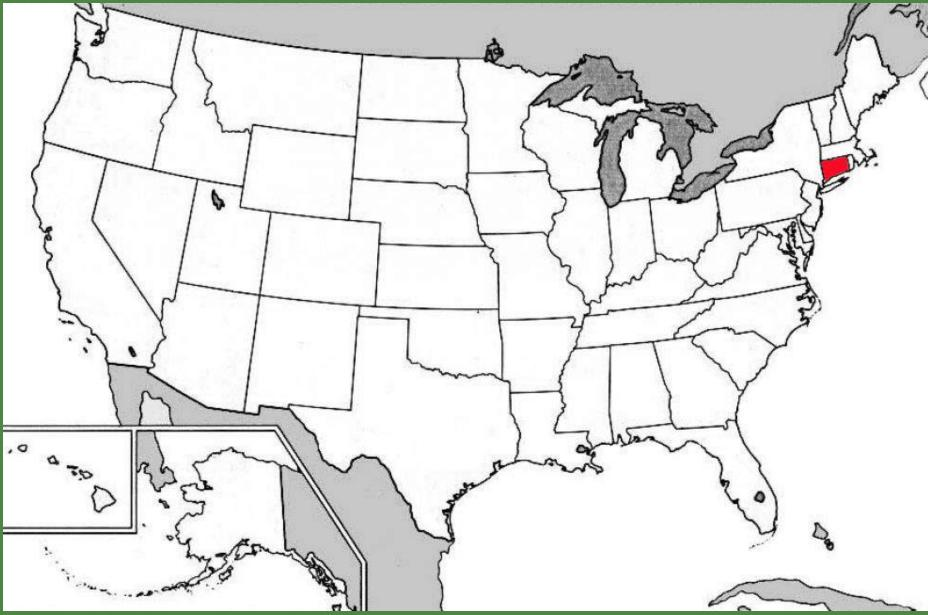
## Connecticut

#### Find Connecticut on this map of the current United States.



## Connecticut

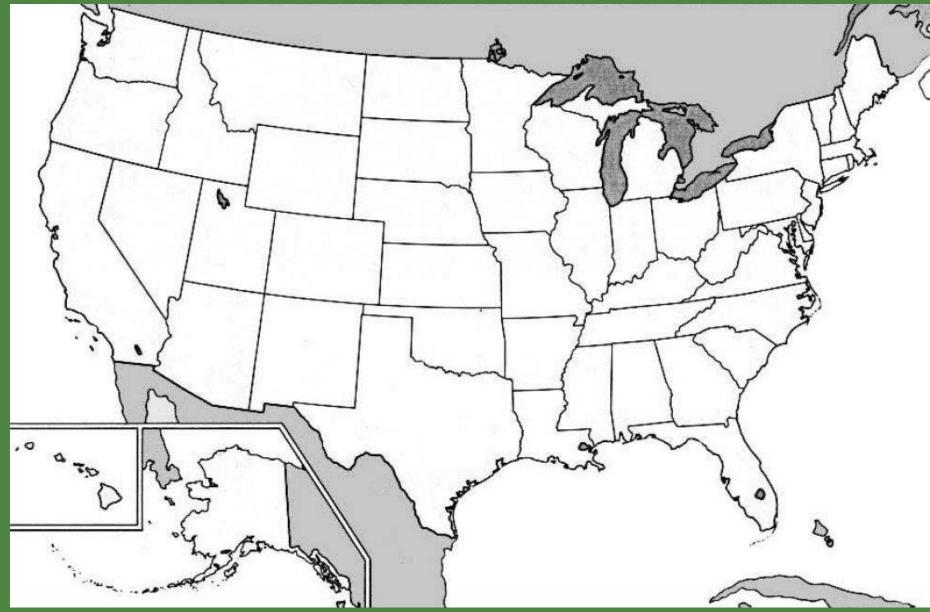
Find Connecticut on this map of the current United States.



Connecticut is now colored red. The image is courtesy of the University of Texas.

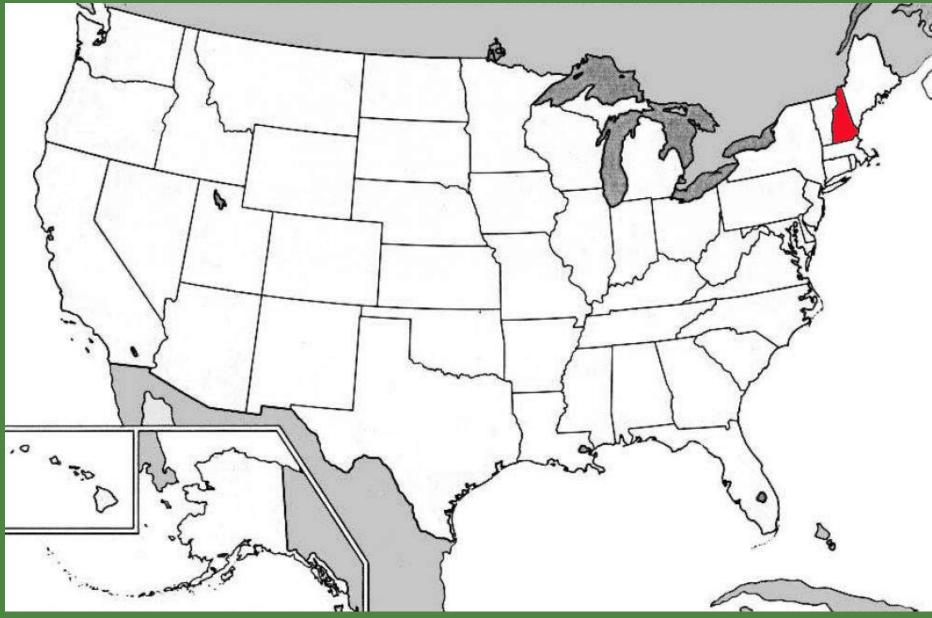
## **New Hampshire**

#### Find New Hampshire on this map of the current United States.



## **New Hampshire**

Find New Hampshire on this map of the current United States.



New Hampshire is now colored red. The image is courtesy of the University of Texas.