The Republican Party Begins

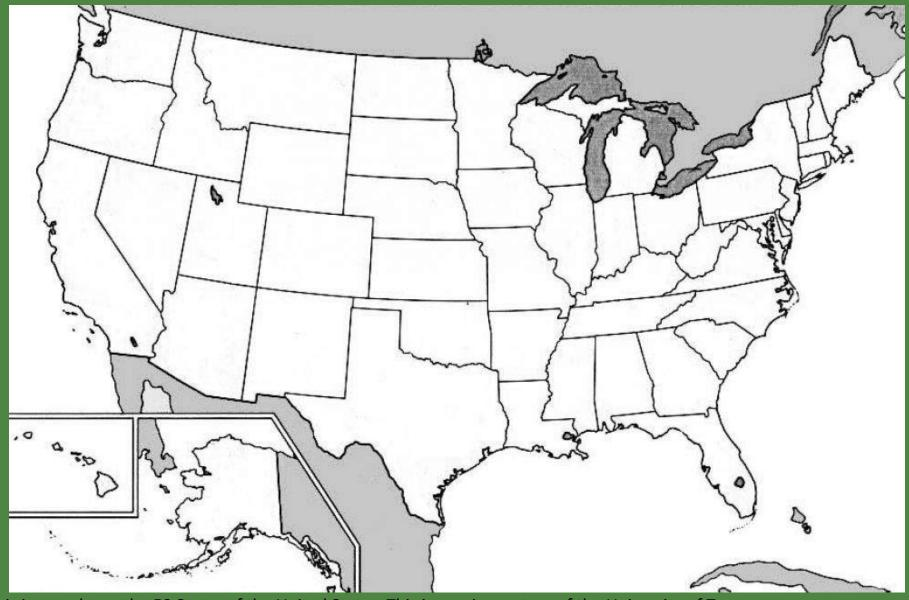
Maps



This map shows the years that Kansas, Nebraska and other areas became organized territories or states. This image is courtesy of bluejayblog.wordpress.com.

Illinois

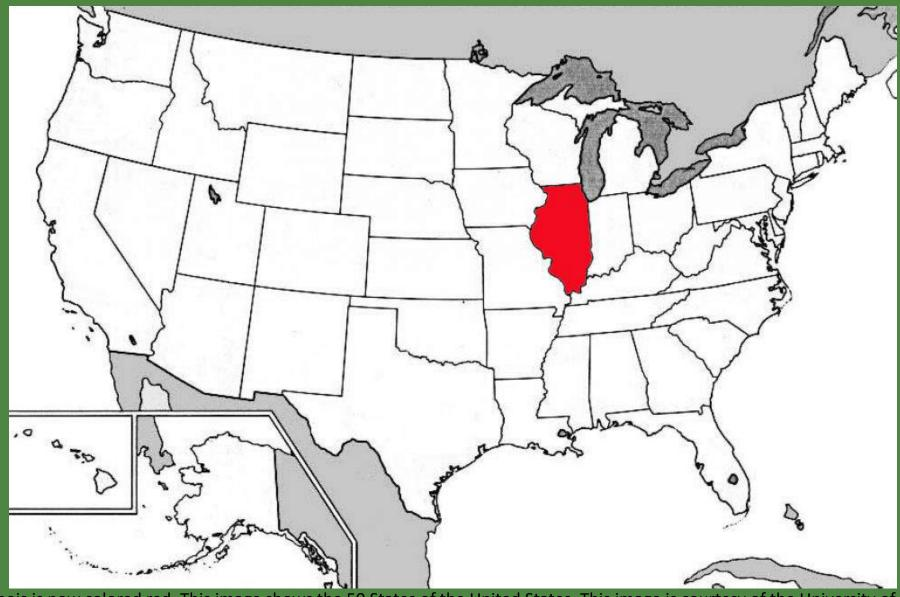
Find Illinois on this map of the 50 States of the United States.



This image shows the 50 States of the United States. This image is courtesy of the University of Texas.

Illinois

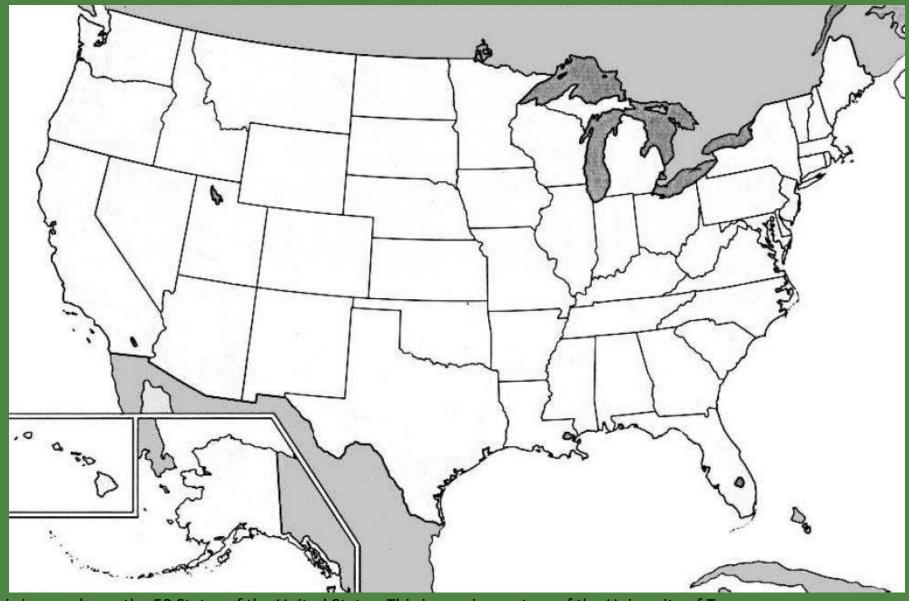
Find Illinois on this map of the 50 States of the United States.



Illinois is now colored red. This image shows the 50 States of the United States. This image is courtesy of the University of Texas.

Kansas

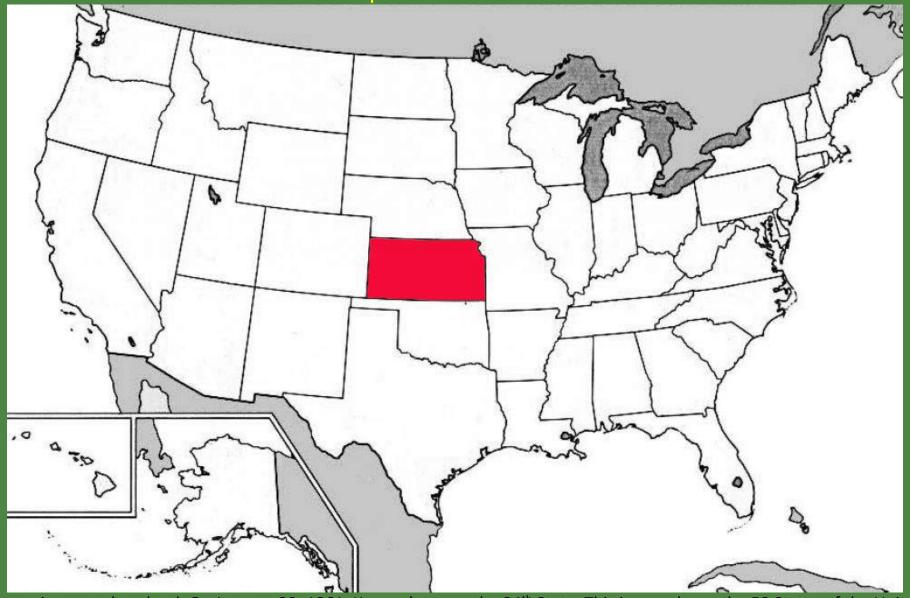
Find Kansas on this map of the 50 States of the United States.



This image shows the 50 States of the United States. This image is courtesy of the University of Texas.

Kansas

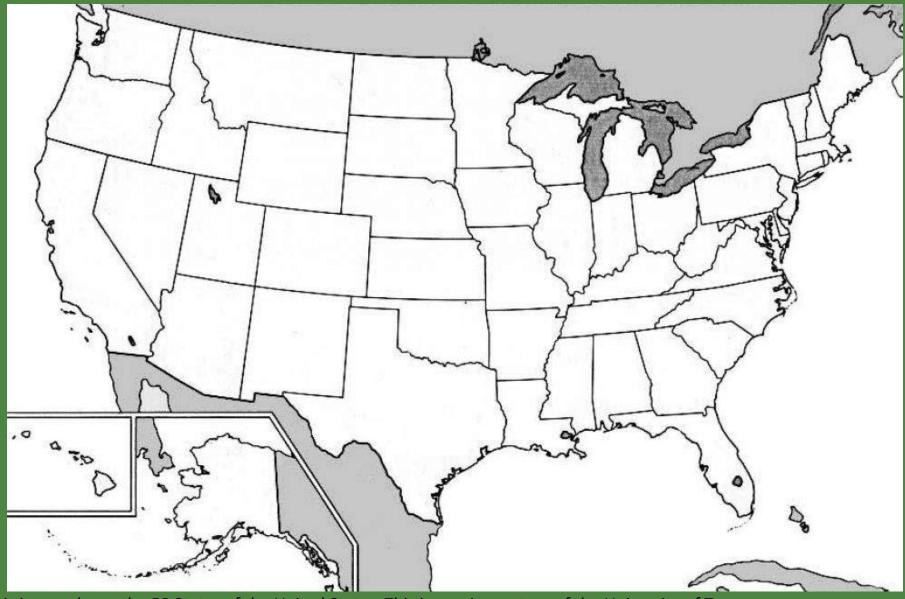
Find Kansas on this map of the 50 States of the United States.



Kansas is now colored red. On January 29, 1861, Kansas became the 34th State. This image shows the 50 States of the United States. This image is courtesy of the University of Texas.

Nebraska

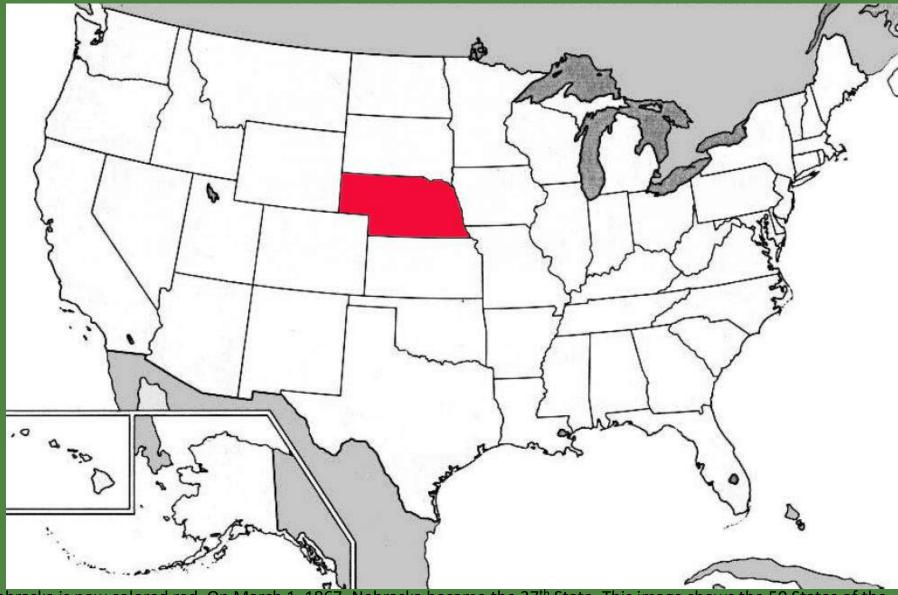
Find Nebraska on this map of the 50 States of the United States.



This image shows the 50 States of the United States. This image is courtesy of the University of Texas.

Nebraska

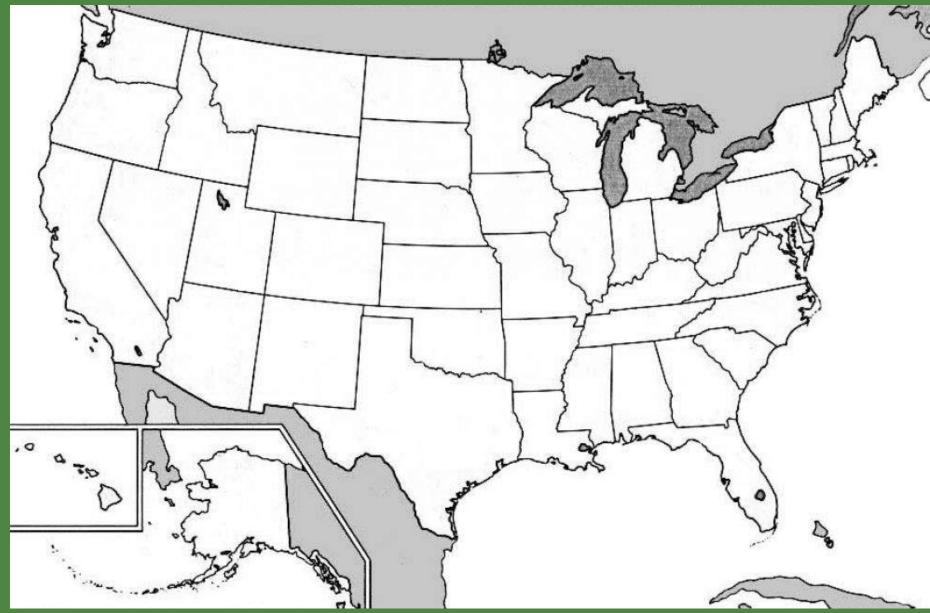
Find Nebraska on this map of the 50 States of the United States.



Nebraska is now colored red. On March 1, 1867, Nebraska became the 37th State. This image shows the 50 States of the United States. This image is courtesy of the University of Texas.

Washington, D.C.

Find Washington, D.C. on this map of the current United States.



This map shows the present boundaries of the states. The image is courtesy of the University of Texas.

Washington, D.C.

Find Washington, D.C. on this map of the current United States.



Washington, D.C. is now marked by a red dot and the words "Washington, D.C." The image is courtesy of the University of Texas.