New England Colonies

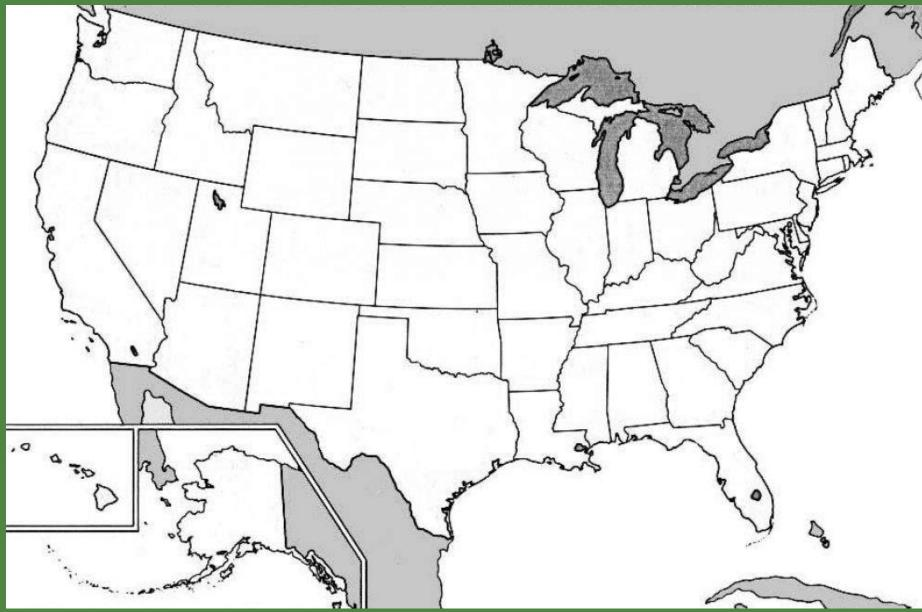
Maps



This is a map of the New England colonies. In purple is Connecticut. In orange is Massachusetts. In Green is New Hampshire. In yellow is Rhode Island. This map is courtesy of 13colonies.swsd.wikispaces.net.

Massachusetts

Find Massachusetts on this map of the 50 States of the United States.



This image shows the 50 States of the United States. This image is courtesy of the University of Texas.

Massachusetts

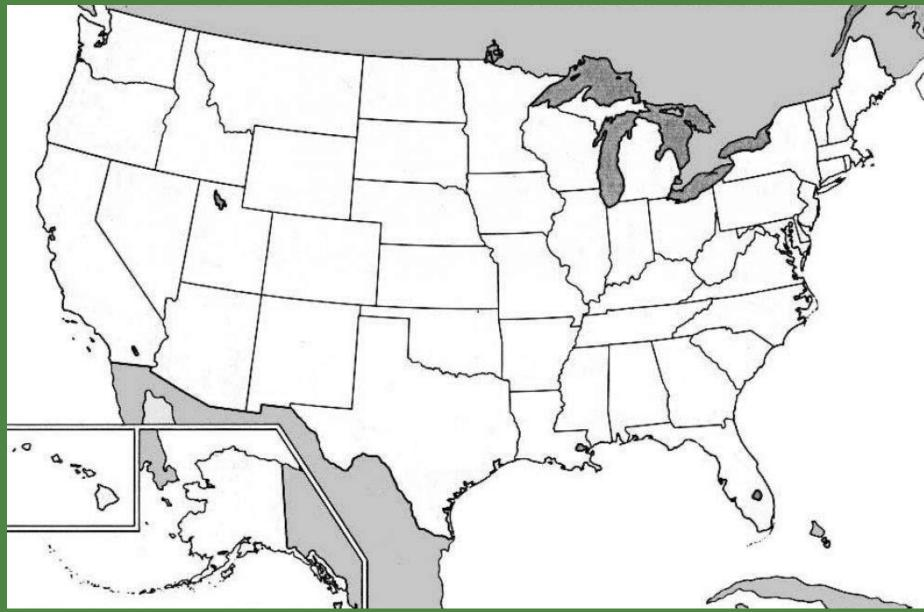
Find Massachusetts on this map of the 50 States of the United States.



Massachusetts is now colored red. On February 6, 1788, Massachusetts became the 6th State. This image shows the 50 States of the United States. This image is courtesy of the University of Texas.

Boston

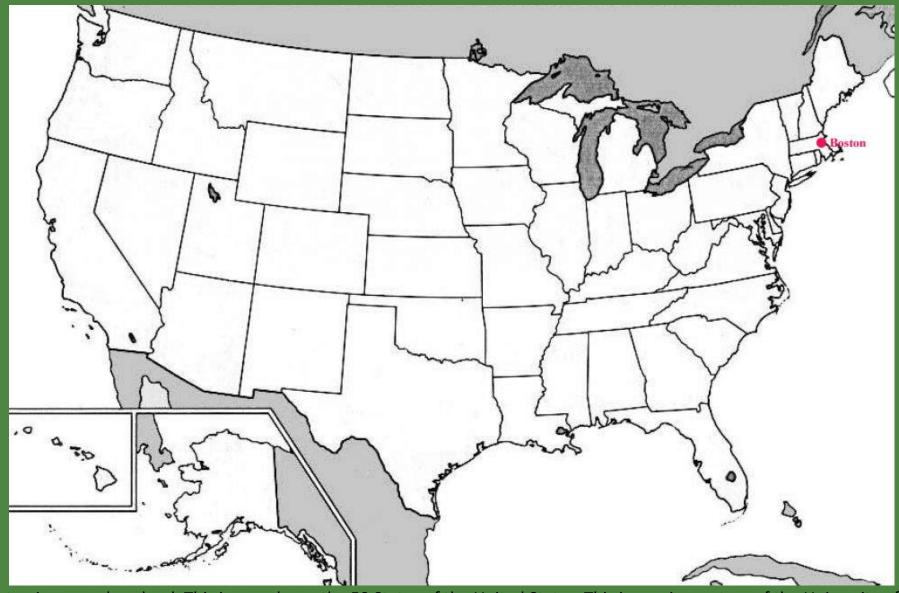
Find Boston on this map of the 50 States of the United States.



This image shows the 50 States of the United States. This image is courtesy of the University of Texas.

Boston

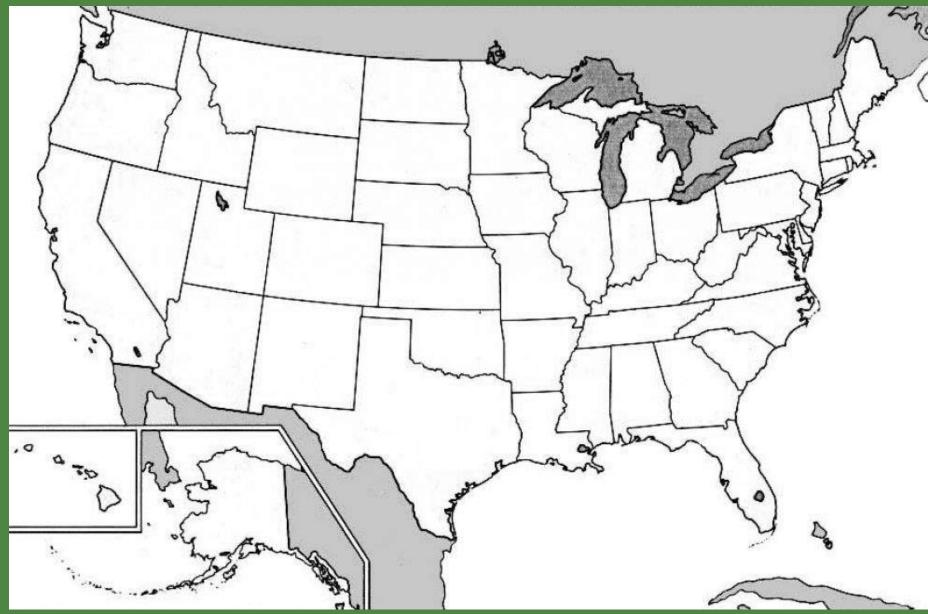
Find Boston on this map of the 50 States of the United States.



Boston is now colored red. This image shows the 50 States of the United States. This image is courtesy of the University of Texas.

Rhode Island

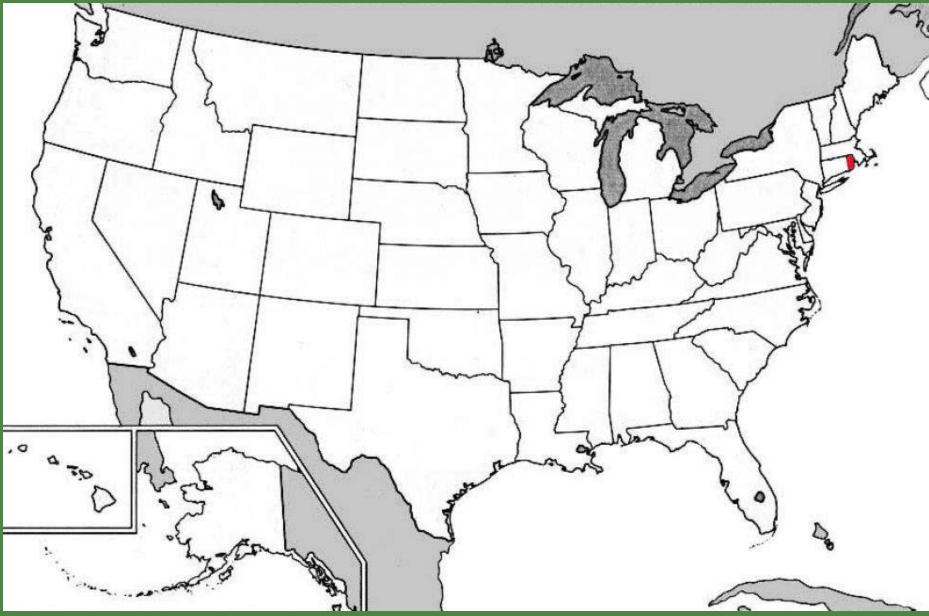
Find Rhode Island on this map of the current United States.



This map shows the present boundaries of the states. The image is courtesy of the University of Texas.

Rhode Island

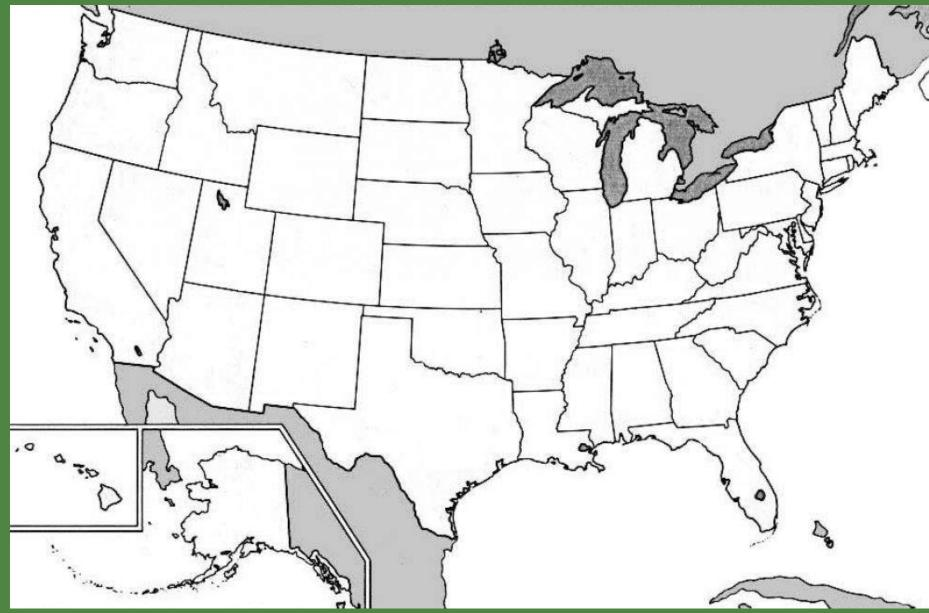
Find Rhode Island on this map of the current United States.



Rhode Island is now colored red. The image is courtesy of the University of Texas.

Connecticut

Find Connecticut on this map of the current United States.



This map shows the present boundaries of the states. The image is courtesy of the University of Texas.

Connecticut

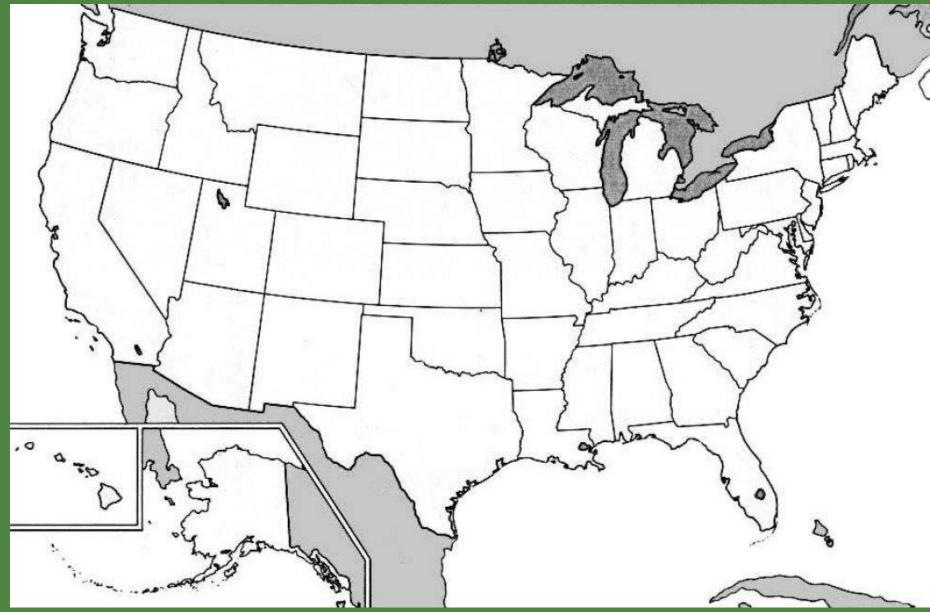
Find Connecticut on this map of the current United States.



Connecticut is now colored red. The image is courtesy of the University of Texas.

New Hampshire

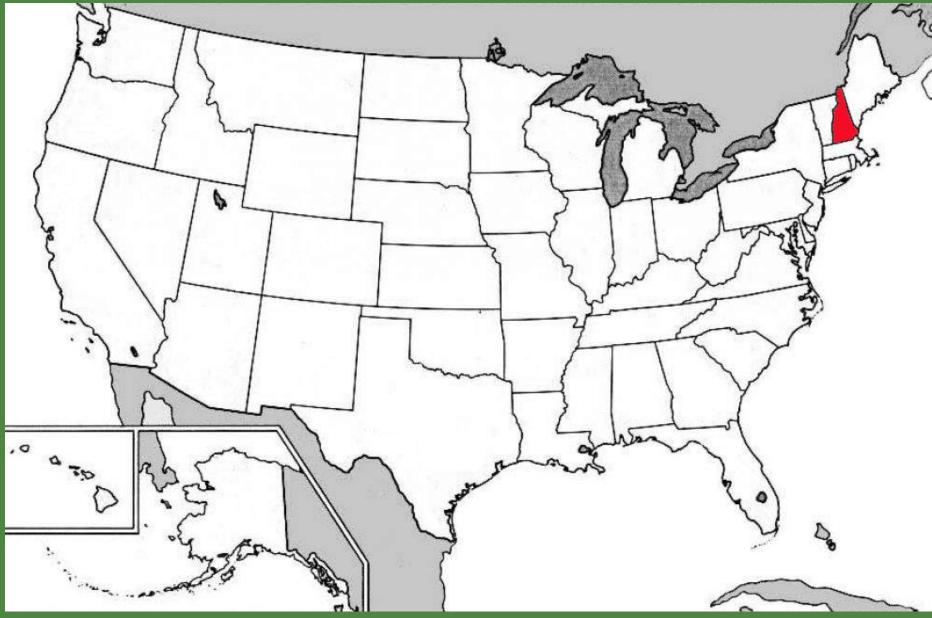
Find New Hampshire on this map of the current United States.



This map shows the present boundaries of the states. The image is courtesy of the University of Texas.

New Hampshire

Find New Hampshire on this map of the current United States.



New Hampshire is now colored red. The image is courtesy of the University of Texas.